UTC Safety Summit Institute for Safety and Operations of Large-Area Rural-Urban Intermodal Systems (SOLARIS)

Chuck Reider, P.E.

Dr. Hao Xu, Assistant Professor, University of Nevada Reno

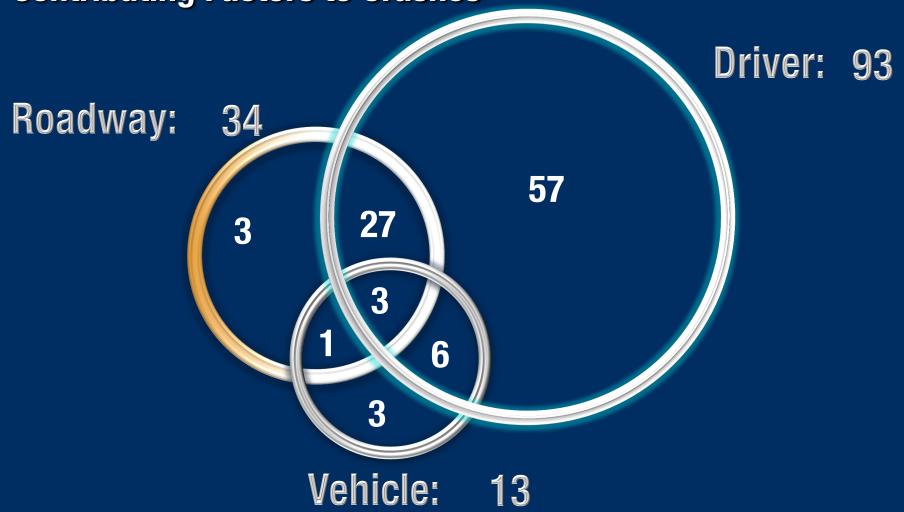
Center of Advanced Transportation Education and Research (CATER)

University of Nevada, Reno (UNR)

March 19 & 20, 2015

Venn Diagram

Contributing Factors to Crashes





SOLARIS

a Tier 1 University
Transportation
Center





Who We Are

- The SOLARIS Institute is a consortium of five outstanding research and higher educational institutions located in the desert southwest uniquely qualified to address issues related to transportation safety, operations and infrastructure.
 - University of Nevada, Reno
 - University of Nevada, Las Vegas
 - Arizona State University
 - University of New Mexico
 - Desert Research Institute

What We Do

- We focus our research on "Large Area Rural/Urban" issues specific to our tri-state area and substantial parts of the U.S. where a sparse network connects smaller cities and towns and also connects the denser networks in large cities.
- We promote intermodal transportation systems for efficient, safe, and economical movement of goods and people. Additionally, the tri-states have abundant solar and other renewable energy resources which could potentially be used as alternative energy sources for the transportation industry.

University of Nevada, Reno

- As the lead university, UNR has three premier tracks in transportation programs:
 - Transportation/traffic
 - Pavements/materials
 - Transportation Infrastructure
- The Department of Civil and Environmental Engineering houses three research centers focusing on these three tracks:
 - The Center for Advanced Transportation Education and Research (CATER)
 - The Western Regional Superpave Center (WRSC)
 - The Center for Civil Engineering Earthquake Research (CCEER)

Education and Workforce Development

Our goals:

- Enhance existing transportation programs by including new course materials for large sparse rural-urban regions.
- Hold workshops, conferences, and continuing education courses that focus on advances in multi-modal infrastructure development, sustainability, and operations and transfer that new research knowledge to the public, industry, and academic communities
- Hold summer camps, internship programs, and provide fellowships.
- Prepare students for careers in transportation and facilitate the placement of successful graduates in government, industry, and academic organizations

Technology Transfer

 Our primary focus will be on peer-reviewed journal publications, presentations at national conferences, technical workshops, short courses, seminars, webinars, and collaboration with U.S. DOT/RITA research clusters.



Research

- SOLARIS focuses on applied research to produce methodologies and tools which can be readily implemented to tackle both longstanding and emerging transportation issues. Our three main research areas are:
 - Traffic Safety Data Management and Crash Mitigation
 - Technologies for Safe Traffic Operations and Management
 - Sustainable and Safe Transportation Infrastructure



- Traffic Safety Data Management and Crash Mitigation
 - Development of a Nevada Statewide Database for Safety Analyst Software
 - SHRP 2 Naturalistic Driving Study Data Usage Guidance for Nevada
 - NDOT SHRP 2 Implementation Assistance Program Project

Development of a Nevada Statewide Database for Safety Analyst Software

- Objectives:
 - Q/A pilot project data for accuracy and coverage
 - Build a database for all statewide SafetyAnalyst data
 - Acquire the remaining data outside the pilot project limits
 - Deliver the SafetyAnalyst to NDOT so they may employ SafetyAnalyst results statewide.

SHRP 2 Naturalistic Driving Study Data Usage Guidance for Nevada

- Objectives:
 - Guidance for selecting NDS data for highway safety analysis in Nevada.
 - Guidance for obtaining different types of NDS data and related information from other data sources.
 - Guidance for using NDS data to improve highway safety in Nevada.

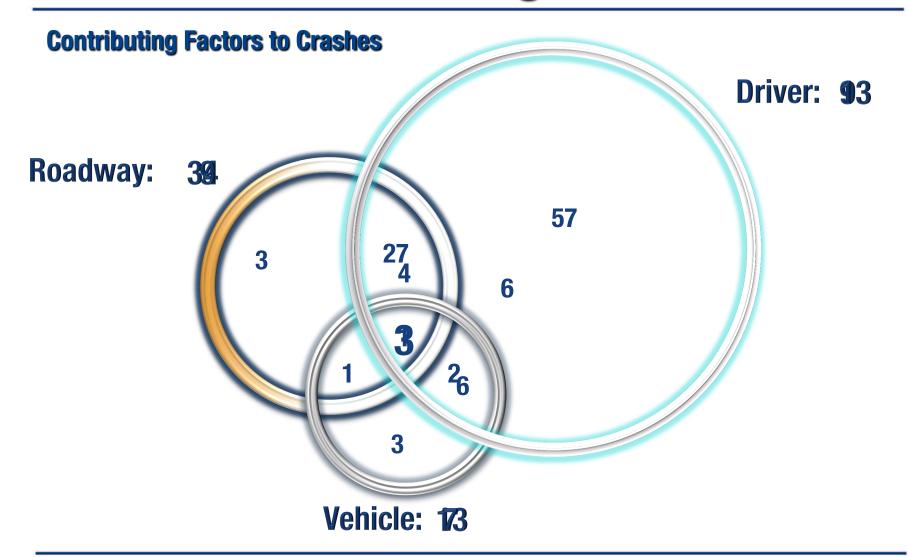
NDOT SHRP 2 Implementation Assistance Program Project

- Objectives:
 - To answer the question of "How driver, vehicle, roadway and environmental features affect turning drivers seeing the conflicting pedestrians?"
 - To identify effective countermeasures

Contact information

- University of Nevada, Reno
 - Center Director, SOLARIS/CATER
 - <u>Dr. Zong Tian</u>
 Associate Professor, University of Nevada, Reno zongt@unr.edu
- University of Nevada, Las Vegas
 - Nader Ghafoori, <u>nader.ghafoori@unlv.edu</u>
 Professor, Department of Civil and Environmental Engineering
- Arizona State University
 - Pitu B. Mirchandani, <u>pitu@asu.edu</u>
 Professor of Computing, Informatics and Decision Systems
- University of New Mexico
 - Rafiqul A. Tarefder, <u>tarefder@unm.edu</u>
 Professor, Department of Civil Engineering
- Desert Research Institute
 - Contact: Alan Gertler, <u>alan.gertler@dri.edu</u>
 Division of Atmospheric Sciences


Venn Diagram



Venn Diagram

Contributing Factors to Crashes

Driver: 103



Drive Safe Nevada

Thank You

Questions?